Web-Based Geographic Information System for Hopeful Family Program (HFP) and Non HFP in Handil Bakti Village

Linda<sup>a</sup>, Syafei Karim<sup>a</sup> & Eko Junirianto<sup>a</sup>

<sup>a</sup> Software Engineering Technology, Agricultural Polytechnic of Samarinda

#### ABSTRACT

Handil Bakti Village, Palaran District, Samarinda City is the oldest village in Palaran District, Samarinda City, Handil Bakti Village. The Indonesian government distributes assistance to the lower class community to help ease the burden in daily life. The assistance programs are the Hope Family Program (HFP) and Non HFP. Information and data about the Hope Family Program (HFP) and Non-HFP communities in Handil Bakti Village are very important so that the assistance provided can be right on target and poverty reduction can be achieved. Therefore, it is necessary to have the role of an information system to identify underprivileged communities and poor household data, so that the assistance distributed can be right on the intended target. One of the identification information systems that can be used is the Geographic Information System (GIS). GIS is very efficient in terms of storing, manipulating, analyzing, and displaying geographic data with the help of spatial data and attribute data. From the explanation above, the authors create a system, namely a geographic information system for the Hope Family Program (HFP) and Non HFP data whose purpose is to make it easier for various parties to access information on community data for the Hope Family Program (HFP) and Non HFP anytime anywhere via the internet, because the web can be accessed easily via desktop and mobile devices

#### **ARTICLE HISTORY**

Received: 01 April 2022 Accepted: 16 June 2022 Published: 01 September 2022

#### **KEYWORDS**

Handil Bakti Village, Hope Family Program (HFP) and Non HFP, Geographic Information System (GIS)

## **CORRESPONDING AUTHOR**

Linda Email: lindamib395@gmail.com

**How to cite:** Linda, Karim, S., & Junirianto, E. (2022). Web-Based Geographic Information System for Hopeful Family Program (HFP) and Non HFP in Handil Bakti Village. *Journal of Geomatics Engineering, Technology, and Sciences (JGETS)*, 1(1), 24 - 31. https://doi.org/10.51967/gets.v1i1.10

## 1. INTRODUCTION

Handil Bakti Village, Palaran Subdistrict, Samarinda City Is the oldest village in Palaran District, Samarinda City, Handi Bakti Village has a population of about 7,619 people. It has fertile agricultural land, it has existed since 1940. It was a village that was included in the administrative area of Anggana District, Kutai Regency. Kartanegara, geographically located at latitude: 0.58 and longitude: 117, why do people call the name Handil Bakti because at that time Handil Bakti was inhabited by people who like to do shifting fields which were inhabited by several tribes, namely the Banjar, Kutai tribes. and the Bugis who are chaired by a traditional leader named "Masturi" then they work hand in hand to make waterways that are used for water flow that can be used to drain rice fields for farming, continue to be directed to the river to flow in community service for residential purposes and farming. According to local residents, the river that empties into a bigger, bigger river is called Handil, because the river was made by community service by the local people, the village that was inhabited at that time was named Handil Bakti so that the village was named Kelurahan Handil Bakti in 1978. The village was changed to a Kelurahan which is part of the

This is Open Access article distributed under the terms of the Creative Commons Attribution License (http://creativecommons.org/ licenses/by/4.0/), which permits, unrestricted use, distribution, and reproduction in any medium, provided the original work is properly cited.

CONTACT Linda № lindamib395@gmail.com

<sup>© 2022</sup> The Author(s). Published by Tanesa Press, Politeknik Pertanian Negeri Samarinda.

Palaran District of Samarinda City which is now Samarinda City (Kelurahan Handil Bakti 2017). The Indonesian government distributes assistance to the lower class community to help ease the burden in daily life. The assistance programs are the Hope Family Program and Non HFP. One of the identification information systems that can be used is the Geographic Information System. GIS is very efficient in terms of storing, manipulating, analyzing, and displaying geographic data with the help of spatial data and attribute data.

GIS can be expected to be a solution and be used as a means to identify and map areas that have underprivileged communities so that they can be used as a means of distributing aid to be provided by the government and other parties. The purpose of using the web on the GIS will make it easier for various parties to access information on community data for the Hopeful Family Program and Non-Hope Family Program anytime and anywhere via the internet, because the web can be accessed easily via desktop and mobile devices. (Bagye, Haqiqi, and Ashari 2019). Based on the problems and technological developments that have been conveyed, the idea emerged the need to create a web-based geographic information system to store data, display a map of the location on the Hope Family Program (HFP) and Non HFP data, and create an API for supporting applications. The author plans to design a web and API using the Laravel framework.

# 2. METHOD

### 2.1. Research Time And Place

The implementation time of this research is 8 (months) months, including proposal preparation activities starting from January 2021 to February 2021, field data collection is carried out in March 2021 to April 2021, system design and design, application creation to thesis writing is carried out in May 2021 to August 2021. This research has been carried out in Handil Bakti Village, Palaran District, Samarinda City as the object to be studied.

### 2.2. Tools and Materials

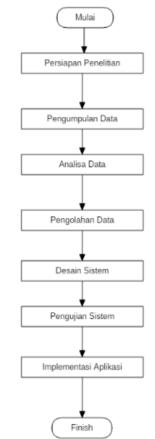
The development of this system uses the following hardware and software specifications tools and materials:

- 1) Hardware:
  - a) Laptop, serves to create data and systems.
  - b) Mobile camera, serves to take pictures of the house for data.
  - c) Transportation is used to make point picks.
- 2) Software:
  - a) XAMPP
  - b) Google Map API

- c) MySql
- d) Microsoft Word
- e) Microsoft Excel
- f) Sublime
- g) Laravel Framework
- h) functions to create HFP and Non HFP Geographic Information Systems.
- 3) Materials used for research are:
  - a) Journal/Literature studies.
  - b) HFP and Non HFP data, needed for research and system development.
  - c) Stationery, needed to record various information related to research.

## 2.3. Research Procedure

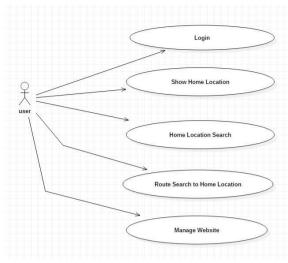
The research flowchart can be seen in Picture 1 below:



Picture 1. Research Procedure

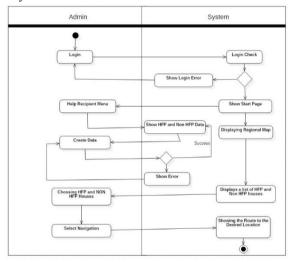
## 2.4. System Design

UML (Unified Modeling Language) was created to make it easier for system developers to discuss with an easy-to-understand modeling language. The types of UML diagrams used to create a Geographic Information System for the distribution of HFP and Non HFP houses are:



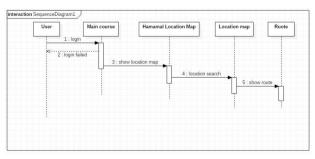
Picture 2. Use Case Diagram

Picture 2 explains this diagram will describe the interaction between users on a system that shows how the system is used.



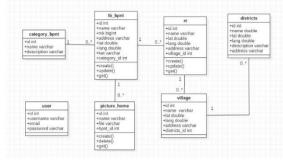
Picture 3. Activity Diagram

Activity diagrams describe how an activity flow in the designed system. The following is an Activity diagram contained in the Geographic Information System for the Hopeful Family Program (HFP) and Non HFP Data. Activity diagram can be seen in Picture 3.



Picture 4. Sequence Diagram

Sequence diagrams describe the behavior of objects in the use case by describing the life time of the object and the messages sent and received between objects. Sequence Diagram can be seen in 4.



Picture 5. Class Diagram

Class diagrams or class diagrams describe the structure of the system in terms of defining the classes that will be created to build the system. Class Diagram can be seen in Picture 5.

# 2.5. Interface Design

In making this research the interface design was made including the front page, login, user register, dashboard, and data display for each entity. The following is an overview of the design of each interface that will be created.

LOGIN	
Email	
Password	
Remember Me Sign In	
I for got my password Register a new membership	

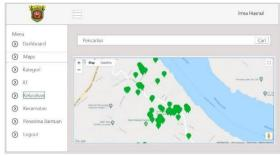
Picture 6. Login Interface Design

Picture 6 is a design for the login page display where there is a textbox for email and a password to login to the dashboard menu.

Menu		
Dashboard	368	217
Maps	РКН	BPNT
	More Info	More info
Stategori		
🕑 RT		
() Kelurahan	526	406
	BST	USULAN DTKS
Kecamatan	More Info	More Info
Penerima Bantuan		
O renerna contant		

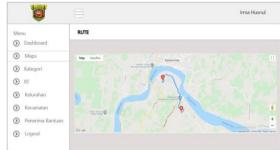
Picture 7. Dashboard Interface Design

Picture 7 is a dashboard page interface design which includes the sidebar menu, and statistical data.



Picture 8. Maps Interface Design

Picture 8 is an interface design for the Maps page which includes several coordinate points for the houses of the beneficiaries.



Picture 9. Route Interface Design

Picture 9 is an interface design for the Route page which includes the point of the house you want to go to, and is visible from the point of the user to the destination house.

9			Irma Husnul
Menu Dashboard Dash	Total Data 4,IF		Œ
S Kategori	Data Kategori		
S RT	Name	icon	Action
Selurahan	PKH		· 2 2
S Kecamatan	BPNT		- Z #
Penerima Bantuan	BST		· 2
D Logout	USULAN DTKS		

Picture 10. Category Interface Design

**Error! Reference source not found.**0 is an interface design for the Category page, which includes several categories, namely: HFP, NCFA, CSA and PROPOSED DTKS.

1				Irma Husnul
Menu Dashboard Maps	Total Data 32↓₹			Œ
S Kategori	Data RT			
O RT		Alamat	Kelurahan	
() Kelurahan	Name	Alamat		Action
Kaluanan	1	JI. Plamboyan	Handil Bakti	- 2 8
S Kecamatan	2	Jl. Nusa Indah	Handil Bakti	·• 💽 🕸
Penerima Bantuan	3	Jl. Nusa Indah	Handil Bakti	* / *
	4	Jl. Melati	Handil Bakti	

Picture 11. RT Interface Design

Picture 11 is an interface design for the RT page which includes 32 RTs located in the Handil Bakti Village.

۱				Irma Husnul
Venu Dashboard Maps	Total Data 1↓ <del></del>			Œ
Kategori	Data Keluraha	n		
	Name	Alamat	Kecamatan	Action
Kelurahan	Handil Bakti	Jl. Melati	Palaran	·· 🗾 🛋
Kecamatan				
Penerima Bantuan				
D Logout				

Picture 12. Village Interface Design

Picture 12 is an interface design for the village page including data and addresses for Handil Bakti Village.

Menu	Total Data	•			
Dashboard	11₹	•			[+
Maps	145				
Kategori	Data Keca	amatan			
RI RI					
S Kelurahan	Name	Alamat	Lat	Lang	Action
2 Returation	Palaran	Jl. Ampera			· · · · · ·
Kecamatan					
Penerima Bantuan					
S Logout					

Picture 13. District Interface Design

Picture 13 is a sub-district page interface design which includes data and addresses of Palaran subdistrict.

Menu	Total Data	4			
Dashboard	and a state of the				<b>F∓</b>
Maps	1↓₹				
Kategori	Data Pend	uduk			
🔊 RT	Name Kepala Keluarga	Name Istri	NIK	Alamat	Tanggal Lahir
Kelurahan	Abas	Atik	6472010106500001	Jl. Plamboyan	01/06/1950
Kecamatan		2,000			
Penerima Bantuan					
D Logout					

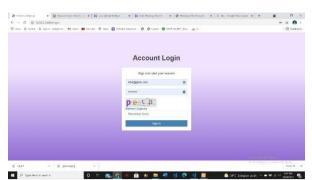
Picture 14. Population Data Interface Design

Picture 14 is an interface design for the Population Data page which includes data on beneficiaries who are in the Handil Bakti Village.

# 3. RESULT AND DISCUSSION

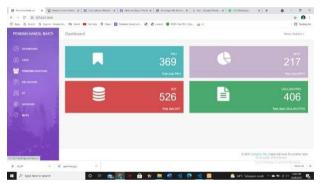
## 3.1. Implementation Interface

The following is a display of the results of the web development of the Geographic Information System for the Hopeful Family Program (HFP) and Non HFP Data. This web is made in such a way to support everything that is needed by the web to run smoothly. HFP and Non HFP Web Displays.



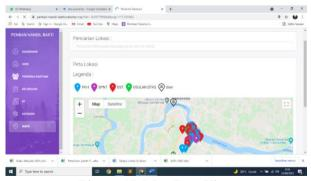
Picture 15. HFP and Non HFP Web Login Pages

**Error! Reference source not found.5** is a display of the HFP and Non HFP web admin login pages where the admin on duty and has been registered, logs in by inputting email, password, and captcha before entering the HFP and Non HFP admin dashboard page.



Picture 16. HFP and Non HFP Web Login Pages

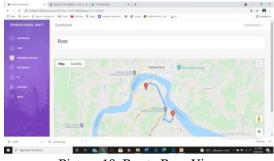
**Error! Reference source not found.**16 is a dashboard page display where this page contains a shortcut to see the number of beneficiaries. Which is directly related to the beneficiary page according to the beneficiary category.



Picture 17. Map Page View

**Error! Reference source not found.** 17 is a map page where there is a search for locations, user coordinate points, beneficiary points, and there is a legend that displays several beneficiary icons, and it appears that

there are several different icons that indicate the existence of beneficiaries in different categories.



Picture 18. Route Page View

Picture 18 is a map page which contains the route to the beneficiary's house in the "handil Bakti" village.

(2) USLN	iilkan Semua, Data Katego	m			
					Tembeh Data +
		ICON	ACTION		
		0	. / 1		
		•	• / =		
SR KATTGOR		9	• / 8		
USURAN	DIKS	9	• / =	1	
and the second					

Picture 19. Category Page View

Picture 19 is a category page consisting of marker icons that are useful for distinguishing each point or marker that appears on the maps page such as the HFP, NCFA, CSA and Proposed DTKS.

Ø fransistation a	👹 Assessed (also have	n - Culor III 🛪 🛛 😆 (CE Wandapp	*   +	0 - 0 ×
← → ○ ○ 1272018000000				a e 🔒 1
E Ann G Seen G September	2.1. 25 (red 6	You'labe 🔮 Mayo 🧰 Pentaco Sesamo A. 4	ð G Lawer 🖷 MAR GLUM (Dec. 🚵 =	El Textoq fut
PENBAN HANDIL BAKTI	Dashboard			Irra Hara/ -
	Menamp	lkan Semua, Data RT		Tantah Dea 🔶
@ ••••	land?	AL 2045	AUTO LIFLANDAN	ACTION
Prosentation Recording	1	J. Planboyan	Handi Bakti	· · ·
[2] HELIPANA	2	J. Nusa Indah	Handil Bakti	
A NATEON	3	J. Nune Isdah	Handil Beitti	
	4	J. Metali	Handil Bakti	· · ·
States and	5	J. Wono Mulyo	Herdi Bakti	· · · ·
	6	J Kenuning	Handi Bakti	
12120.0000ma	7	J. JEMBER BARU	Handi Gakti	• / •
8 okj8	E gardating	X)		the or Sectory, or an index Without
P Type here to search		0 = 💼 🛜 🖗 🔒	* 🖿 📲 🗐 🕐 🗐 📓	🔒 SIPC Sebagian cerail: A 👄 🐿 /E 01 🔐 RADAR
	Р	icture 20.	RT Page Vi	iew

Picture 20 is a RT page where there is a table that displays all RT data in the Handil bakti sub-district.

Investableten K	🔯 Annier Cole Anton - Cole 🕱	x quintening	*		o - n
-) C' @ W/dd1000/on	uraham.				* 0
Ann 6 South 6 Sprin-Deep	pene. M Genel 🖬 Soulide 🤉 S	es 🖬 fenter learnala. 🛛 🕯	Lanel State CLIM (Don. )	4.5	E hory
	Dashboard				Irma Haarial +
	Menampilkan Semu	a, Data Kelurahan			Tantian Data +
	NHE	ALABSET .	RECIMATIAN	ACICIN	
and the second states in the	Handi Bakt	Jl. Molati	Palaran		
0 mars					
O TROUGHER AND				0.20	1 Create Ter, made with love for a teller wet Activistic Windows
4.0	R settering A				Street of the second se

Picture 21. Village Page View

Picture 21 is a village page like the other menus that display Village data.

										\$	0
Appe & Seint & Sprin-Deopt	AL M Graf D To	ube 9 Max	Tentaur Science A.	0 0 inent 0	MM GOM : D	44				10 ~	atre
PENBAN HANDIL BAKTI	Dashboard								ima	Hostul -	
() планислиц	Film										
(S) 1998	Pilih Kalegori	Bantuan								-	
Martines Exercises											
E RELISIANA	Menampilka	n Semua,	Data Penduduk						Tambath	Nata 🕂	
周 =	10120 <b>10</b> w	100.0						animite			
ST NATURON	NAMA KENALA VELIGATION	HAMA LETTE	. MK	ALAMA 1	SANDSA (	NUMBER	PRODUKAM ()	KOORDWAY	html:		
		ADIK RISMA	6472016012850002	A TRIKORA, RT 25	1985-12-	6472010002000478	PKH	atorong	• •	•	
© mars		PUTRI		11.40	20						
O mare				,RL1	20		РКН	mount E			
⊙	A ARIFUDDIN		7308170107820257		1982-01- 01	6472010002000363		moont	Windows	•	

Picture 22. Help Beneficiary Page View

Picture 22 is the beneficiary page where there is a table that displays all data on the people who received assistance in the "Handil Bakti" village.

PENBAN HANDIL BAKTI	Dashboard			lima Huand +
() визначива	Detail Penerima Bantuan			-
(Q) 1000	HARAL PERSON A VELSANCA	NAME OF THE		and the state of the second
	SUYADI	SULIANTI	6472011407720001	
and the second	ALANA)	two like carel.	JUNEAR NEELINGALA.	The second second
ELUCARAN	JL. GOTONG ROYONG, RT. 23	1972-07-14	t Keluarpa	A A A A A
S ar	BOKSTD.		INVESTIGATION OF	
	6472010002000537	3 Orang	November 2017	Preview Foto Huevah
SE KATEGORI				
O MAPS	BPNT	-0.544164	117.159641	
She with				
		Back		
and the second second				

Picture 23. Data Detail Page

Picture 23 is a data detail page, which shows complete community data and a photo of the beneficiary's house.

### 3.2. API Apllication "HFP and Non-HFP"

### 1. HFP and Non HFP Web API

The following is a snippet of the HTTP request test results for the HFP and Non HFP Web APIs using Postman and the response results from HTTP requests in the form of json data.

# 2. HFP and Non HFP Web Login API

HFP and Non HFP login API are admin authentication APIs for managing beneficiary data with JWT security. For API requests, login using postman with the POST method and the URL https://penbenhandil-bakti.website/api/login and fill in the body form-urlencoded in the email key and password. Here's the input process in postman.

1 POST /api/login

2 Host:penben-handil-bakti.website

```
3 Conten-Type: application/x-wwww-form-urlencoded
```

4 Accept: application/json

5 email=admin@gmail.com&password=handilbakti

#### Picture 24. Login API

Then the result in the form of a response in the form of a json where the 2nd line is the token that is obtained if successfully logged in and the 5th to 11th lines are the admin who manages the recipient's data manager based on the email and password entered.

1	
2	"access_token": "ey/MeX4103/XV1QULC/H6G10137Uz1UU39. ey/De3/X011od#Mczpc1Luxc6WinkUUMhbm/pbC11Vn8x55300zaX03XGHc61c1zvz22u1ixLaiF015ovlj9(Nt4597A1LC1LeHL0)E2/L13M7W00s1a51211907Y
	zhjcw070 MdSwianRpIjoiNFRyhiphkH8VOdUtC20k2byIsInH1YiI6HiwicH021joi00d1M6FmNMmOM2kH704MTJw2GVj07cwH7NH7R1MGIMDC1M02hYS39.
	ZpyPky-s7iL0pVZHg6D09RYYJ6t2Wt-8vyBdhsNhKDo",
3	"token_type": "bearer",
4	"expires_in": 21600,
5	"user": {
6	157: 2,
7	"name": "admin",
8	"email": "admin@gmail.com",
9	"email_verified_at": m11,
10	"created_at": "2020-08-13T17:54:33.0000002",
11	"updated_at": "2021-08-18705:47:51.0000002",
12	"deleted_at": mull
13	1

Picture 25. Result API Login

# 3. Help Recipient Data API

The data transaction API with the GET method is an API that displays beneficiary data. To request API data the beneficiary uses the postman with the GET method and the URL https://penben-handilbakti.website/api/bpnts and fills in the Header in the Authorizaton, Accept and Content-Type keys where the value of the Authorization key is a token bearer which we get after logging in. Here's the input process in postman.

1	GET /api/bpnts
2	Host: penben-handil-bakti.website
3	Authorization: BearereyJ0eXAiDiJKVIQiLCJhbGciOiJIUzI1NiJ9.
	eyJpc3MiOiJodHRwczpcL1wvcGVuYmVuLWhhbmRpbC1iYWt0aS53ZWJzaXR1XC9hcG1cL2xvZ21uIiwiaWF0IjoxNjMwMjM4ODE4LC
	31eHAiOjE2MzAyMDI0MTgsIm5iZiI6MTYzMDIzODgxOCwianRpIjoiVkc2YmJERGZnU1h2YzMqSSIsInM1YiI6MiwicH32Ijoi00d1
	MGFmNWmOWZkMTU4MTJmZGVjOTcxNTNIhMTR1MGIvADc1NDZhYS39.18cQSixQ4mCDzzAj1G8FOTnvTUtb59v@p7cT00IOF40
4	Accept:application/json
5	Conten-Type:application/json

Picture 26. Help Recipient Data API

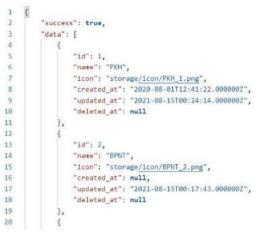
### 4. Category Data API

Category Data API with GET method is an API that displays the current beneficiary category. For category data API requests, use postman with the GET method and the URL https://penben-handilbakti.website/api/getKategori and fill in the Header in the Authorization, Accept and Content-Type keys. The input process in Postman is as follows.



Picture 27. Category API

Then the results in the form of a response in the form of json data where in the 3rd to 34th lines contain category data based on the beneficiary where in the 7th line is an icon and the 6th line is the name of the beneficiary by category.



Picture 28. Category API Result

## 3.3. HFP and Non HFP Web UI/UX Testing

UI/UX testing for HFP and Non HFP websites was conducted using the SUS (System Usability Scale) questionnaire. The following data on the results of the SUS calculation are shown in **Error! Reference source not found.**.

Tabel 1. Data from the calculation of SUS web HFP and Non HFP

$ \begin{array}{c ccccccccccccccccccccccccccccccccccc$	
$ \begin{array}{c ccccccccccccccccccccccccccccccccccc$	
$ \begin{array}{c ccccccccccccccccccccccccccccccccccc$	_
$ \begin{array}{c ccccccccccccccccccccccccccccccccccc$	
R15 4 1 25 62.5 62.5 61 67 </td <td></td>	
R16 3 3 1 3 3 3 3 1 26 65   R17 3 </td <td></td>	
R17 3	
R18 4 3 4 3 4 3 4 3 4 3 1 4 33 82.5	
R19 3 3 3 3 3 3 3 3 3 3 3 3 3 75	
R20 4 3 4 4 4 4 4 4 4 1 36 90	
R21 3 3 3 3 3 3 3 3 3 3 3 30 75	
R22 3 1 3 1 3 1 3 1 3 1 20 50	
R23 3 1 3 1 3 1 3 1 20 50	
R24 0 3 2 1 4 3 0 1 4 4 22 55	
R25 3 2 4 4 4 2 4 3 4 4 34 85	
Average Score 72	

After calculating the respondent's data, to calculate the value of the SUS score, the average value of the SUS score was calculated as 72. This proves that the test from the Penben web can be accepted because the value obtained is above the average and gets a grade C grade. as shown in Figure 9 and get a good rating (good).

### 4. CONCLUSIONS

From the results of testing and analysis of the HFP and Non HFP Web and API, it can be concluded that the HFP and Non HFP webs have been successfully created with the Laravel framework where the system is managed by the admin and which makes it easier to search for beneficiary data according to the aid category and can find the location of the beneficiary's house. Each data collection can be recorded and stored in the database and can be viewed on the beneficiary's web page. The HFP and Non HFP web login APIs have been successfully created with JWT security where the authentication process for API logins uses an email and password. The beneficiary data API succeeded in displaying data based on data that received assistance in the "handil Bakti" village along with the details of the recorded data and the category data API succeeded in displaying beneficiary data according to the existing categories.

#### 5. ACKNOWLEDGMENTS

The authors would like to thank the Software Engineering Technology, Department of Engineering and Informatics, Samarinda State Agricultural Polytechnic which has given the author the opportunity to carry out research. This research is one of the requirements for completing the Diploma 4 Study Program at the Samarinda State Agricultural Polytechnic. The authors also thank the Department of Engineering and Informatics who have provided media for publishing scientific papers in the form of journals.

## 6. REFERENCES

- Aglendy R. O. (2017). "Sistem Informasi Geografis Untuk Pemetaan Sebaran Penjemputan Ikan Dengan Metode Ant Colony Optimization (ACO)." Universitas Jember. https://repository.unej.ac.id/bitstream/handle/ 123456789/83771/Aglendy Rois Oktavirdi -122410101073\_.pdf?sequence=1&isAllowed=y.
- Agnia L. (2019). "Pemetaan Rumah Tangga Miskin Menggunakan Sistem Informasi Geografi Di Kecamatan Suruh Kabupaten Semarang." Universitas Negeri Semarang.
- Bagye W, Lalu Z. H, and Maulana A. (2019). "Sistem Informasi Geografis Persebaran Masyarakat Miskin (DAMASKIN) Di Desa Monggas Berbasis Web." 2(2): 9–16.
- Junirianto, E. (2018). "Pemograman Web Dengan Framework Laravel." https://scholar.google.com/citations?view\_op= view\_citation&hl=id&user=zFlaenoAAAAJ&cit

ation\_for\_view=zFlaenoAAAAJ:ufrVoPGSRks C.

- Junirianto, E. (2019). "Pengembangan Aplikasi Evaluasi Dosen Berbasis Android Dengan Keamanan Json Web Token (JWT)." JOINTECS (Journal of Information Technology and Computer Science) 4(3): 87.
- Karim S, et al. (2019). "Sistem Informasi Geografis Pengelolaan Daerah Aliran Sungai ( Das ).": 51– 59.
- "Handil Bakti Village." (2017). http://kel-handilbakti.samarindakota.go.id/pages/sejarah-VFPMJ.
- LBS, Ilda . (2020). "Sistem Informasi Geografis Pemetaan Jaringan Jalan Kabupaten Pada Dinas Pekerjaan Umum Bina Marga Kabupaten Mandailing Natal." http://repository.uinsuska.ac.id/25892/1/full betul.pdf.
- Maharani, S, Dina A, and Awang H.K. (2017). "Sistem Informasi Geografis Pemetaan Masjid Di Samarinda Berbasis Web." 11: 9–20. http://www.academia.edu/download/6069480 2/Sistem\_Informasi\_Geografis\_Pemetaan\_Masji d\_di\_Sama20190924-109961-uged23.pdf.
- Marjuki, B. (2014). Sistem Informasi Geografi Menggunakan QGIS 2.0.1. Bramantiyo Marjuki. https://www.google.co.id/books/edition/Siste m\_Informasi\_Geografi\_Menggunakan\_QG/9Eg VCAAAQBAJ?hl=id&gbpv=1.
- Naro, R P, Wahyuni E. S, and Karim S. (2021). "Sistem Informasi Geografis Pemetaan Titik Rest Area Pada Jalan Poros Jalur Samarinda - Penajam Paser Utara Berbasis Web." 1(October 2020): 29– 36.

- Purwanto D. Nugroho E. (2017). "Marker Berbeda-Beda Untuk Sistem Informasi Geografis Menggunakan PHP, Google Map Api Dan Akses Langsung Ke MySql." 13(September): 71–82.
- Rafiudin M. (2016). "Impelementasi Program Keluarga Harapan Di Kecamatan Wanasalam Kabupaten Lebak."
- Sandi A. (2017). "Mengenal Apa Itu Web API." Code Politan. https://www.codepolitan.com/mengenal-apa-

itu-web-api-5a0c2855799c8. Santoso, B. H, and Zahra S. (2016). "An Indonesian Adaptation of the System Usability Scale (SUS)." : 145–48.

https://ieeexplore.ieee.org/abstract/document/7872776/authors#authors.

- Solichin, A. (2016). Pemograman WEB Dengan PHP Dan MYSQL. ed. Goenawan Brotosaputro. Penerbit Budi Luhur. https://www.google.co.id/books/edition/Pemr ograman\_Web\_dengan\_PHP\_dan\_MySQL/k8-GDAAAQBAJ?h1=id&gbpv=1&dq=penjelasan +web&printsec=frontcover.
- Svennerberg, G. (2010). Google Maps Api. companion ebook.
- Yudhanto Y, and Adi H.P. (2019). Mudah Menguasai Framework Laravel. Jakarta: Penerbit PT Elex Media Komputindo. https://www.google.co.id/books/edition/Muda h\_Menguasai\_Framework\_Laravel/8tKdDwAA QBAJ?h1=id&gbpv=1&dq=inauthor:%22Yudho +Yudhanto+dan+Helmi+Adi+Prasetyo%22&pr intsec=frontcover.